Vision Zero Truckee Meadows






- October, 2017 Kickoff Meeting
- City of Reno's Pedestrian Safety Working Group Transitioned to a Key Stakeholder
- Over 20 Regional Partners & Growing
 - Members of the public
- Provide a comprehensive, multidisciplinary approach to improving pedestrian safety throughout the region

Vision Zero Truckee Meadows







A National Tier 1 University

































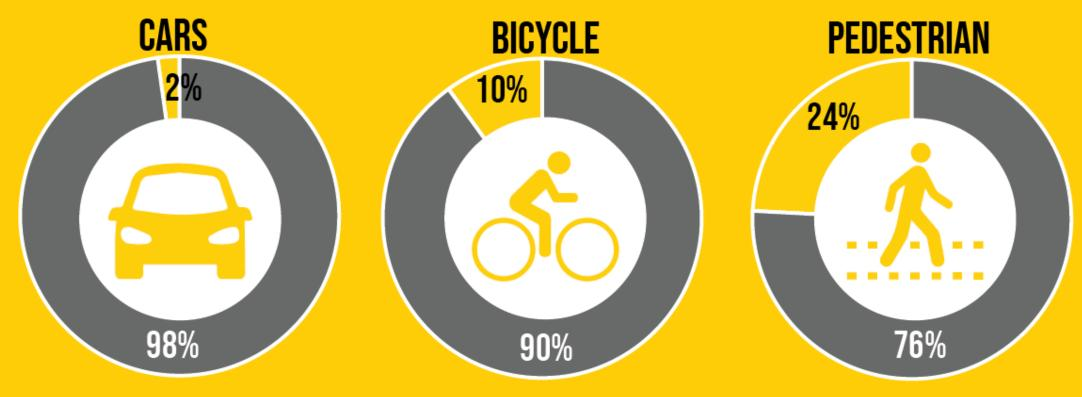




Most Vulnerable Road User

2013 - 2017 Crash Data

Share of victims who were killed or seriously injured



Pedestrian Fatality Data



- National:
 - Estimated 3,441 pedestrians died nationally in the 1st 6 months of 2021
 - 17% increase over that period in previous years
- Nevada:
 - 2021 Deadliest Year on Nevada Roadways
 - 382 fatalities
 - 324 in fatalities in 2020
 - Pedestrian Fatalities in Nevada
 - 2021 85
 - 2020 82
 - January 1 April 30 2022 there were 30 pedestrian fatalities statewide

Pedestrian Fatality Data Washoe



Pedestrian Fatalities by Year:

2021	10
2020	12
2019	15
2018	13
2017	11
2016	15
2015	6
2014	12
2013	7
2012	9
2011	12

122
Pedestrian
Fatalities

FARS Data for Washoe County

January 1 –
 April 30, 2022

COUNTY	2021 Pedestrian	2022 Pedestrian
CARSON	0	0
CHURCHILL	1	1
CLARK	20	27
DOUGLAS	0	0
ELKO	0	0
ESMERALDA	0	0
EUREKA	0	0
HUMBOLDT	0	0
LANDER	0	0
LINCOLN	0	0
LYON	1	0
MINERAL	0	0
NYE	1	0
PERSHING	0	0
STOREY	_0	0
WASHOE	_2	2
WHITE PINE	0	0
Reporting Period Total	25	30
Total	87	

DATE OF REPORT: 05/05/2022

DATA AS OF: 64/30/2022

TO: PUBLIC SAFETY, DIRECTOR NDOT, HIGHWAY SAFETY COORDINATOR, NDOT TRAFFIC ENGINEERING, FHWA, LAW ENFORCEMENT AGENCIES

M: THE OFFICE OF TRAFFIC BAPETY, STATE FATAL DATA
PREPARED BY: AMANDA BRANDENBURG FARS ANALYST

SUBJECT: FATALITIES BY COUNTY, PERSON TYPE, DAY, MONTH, YEAR AND PERCENT CHANGE.

Month	2021 Crashes	2022 Crashes	% Charge	Month	2021 Fatata	2022 Fatata	Change
JAN	20	16	44.53%	JAN	33	25	-24.24%
FEB	17.	22	29.41%	FEB	- 21	23	9:52%
MAR	24	29	20.83%	MAIL	27	29	7,41%
APR	30	21	-30.00%	APR	32	22	31.25%
MAY	0	0.	0.00%	MAY	0	. 0	0.00%
JUN	0	0	0.00%	JUN	0	. 0	0.00%
piot.	0	0	0.00%	JUL	0	. 0	0.00%
AUG	· a	0	0.00%	AUG	0		0.00%
SEP	0	0	0.00%	SEP	0	. 0	0.00%
OCT	0	0	0,00%	OCT	0	0	0.00%
NOV	0	0	0.00%	NOV	0	0	0.00%
CEC	0	0	0.00%	DEC	0	0	0,00%
Reporting Period Total	100	88	-12,00%	Reporting Pariod Total	113	. 19	-13.39%
Total	357			Total	361		

KNOWN FATAL COMPARISON BETWEEN 2020 AND 2021.

COUNTY	2021 Crashes	2022 Crashes	% Change	2021 Fatalities	2022 Fatalities	% Change	2021 Occupants	2022 Occupanta	% Change	2021 Unrestrained	2022 Unrestrained	% Citange
CARSON	D	0	0.00%	0	D	0.00%	0	0	0,00%	. 0	. 0	0.00%
CHURCHILL	3	2 2	-23,33%	47()	2	-60.00%	35.5	1	-68.67%	2	5 31	-80,00%
CLARK	es	72	18.03%	66	82	24.24%	29	-37	27,50%	10	. 18	50,00%
DOUGLAS		3 3 3	-66.67%	3	1: 2	-05.57%	200	4	-68.67%	1 1	. 0	-100 00%
ELKO	3 3	2	100.00%	3	3	0.00%	30.0	- 2	-333.33%	2	2	0.00%
ESMERALDA	D	0	0.00%	0	D	0.00%	0	D	0.00%	. 0		0.00%
EUREKA	2	0	-100:00%	2	D	-100.00%	2	0	-100.00%	2		~100.00%
HUMBOLDT	2	3 1 3	-80.00% ·	3	11. 7	-65.57%	3.	4	e13.83-	2		-100.00%
LANDER	D		0.00%	0	D	0.00%	0	. 0	0.00%	. 0		0.00%
LINCOLN:	2	3 31 8	-80.00%	2	10.00	-60.00%	1111	1.40	0.00%	4	2 21	0.00%
LYON	1.4		-100.00%	4	D	-100.00%	3:	0	-100.00%	1 1	. 0	<100.00%
MINERAL	3 31	0	-100.00%	1 2	D 3	-100.00%	1 .	D	-100.00%	2 11	. 0	-100,00%
NYL	7	2 2	-21.42%	110 0	2	411.82%	10	4.0	-90.00%		2 (1	485,00%
PERSHING		. 0	0.00%		0	0.00%	0		0.00%		. 0	13.00%
STOREY	3 3	0	-100.00%	1 2	0	-100.00%	0	. 0	0.00%	. 0	. 0	0.00%
WASHOE	- 11	7	-36.36%	110	7	-36.36%	8	4	-33.33%	3	S 18	-86.67%
WHITE PINE	- 2	. 0	-100.00%	2	D	-100.00%	2		-100.00%	2	. 0	-100,00%
Reporting Period Total	100	88	-12.00%	113	99	-12.39%	68	48	-27.27%	33	21	-36.36%
Total	357		- 3	301			207			74		

KNOWN COMPARISON OF FATALITIES BY PERSON TYPE BETWEEN 2020 AND 2021.

COUNTY	2021 Pedestrian	2022 Pedestrian	% Charge	2021 Motorcyclist	2022 Motorcyclist	% Change	2021 Bicyclat	2022 Dicyclat	% Change	2021 Other Scooter, Moped, ATV	2022 Other Scooter, Moped, ATV	% Change
CARSON.	D	0 0	0.00%	0.	D	0.00%	0	0	0.00%	. 0	. 0	0.00%
CHURCHILL	3 1	3 1 8	0.00%	0	D	0.00%	0	D.	0.00%	0	. 0	0.00%
CLARK	20	27	35.00%	15	14	-6.07%	2	- 4	100.00%	. 0	. 0	11.00%
DOUGLAS	0	. 0	0.00%	0	0	0.00%	0.00		0.00%		. 0	13.000%
ELKO	0	0	0.00%	. 0	10.00	100.00%	0 3	. 0	0.00%			0.00%
I SMERALDA	0	0	0.00%	0	0	0.00%	0	D	0.00%		. 0	0.00%
EUREKA	0	0	0.00%	0	0	0.00%	0		0.00%			0.00%
HUMBOLDT	0	0	0.00%	. 0	0 0	0,00%	0 3	. 0	0.00%			0.00%
LANDER	0	0	0.00%	0	0	0.00%	0		0.00%	. 0		0.00%
LINCOLN		0	0.00%	11. 3	0	-100.00%	0		0.00%	. 0		0.00%
LYON	8 74	0	-100.00%	0	0	0.00%	0		0.00%	0		0.00%
MINERAL	. 0	0	0.00%	0	0	0.00%	0	- 0	0.00%	. 0		0.00%
NYE	0.01	0	-100.00%	0	1000	100.00%	0	- D	0.00%	. 0		0.00%
PERSHING	0	0	0.00%	0.	0	0.00%	0		0.00%	0		0.00%
STOREY	D	0	0.00%	91.3	0.	-100.00%	0	0	0.00%	. 0		0.00%
NASHOE	92	0 2 0	0.00%	3	10.00	-66.67%	0	. 0	0.00%	. 0		0.00%
WHITE PINE		a a	0.00%	0	0	0.00%	0	D	0.00%		. 0	D.00%
Reporting Period Total	25	30	25.00%	20	17	-15.00%		4	100.00%			0.00%
Total	67	(t) 92	-	80	77		7		i.		0.	io.

THIS REPORT IS A POINT IN TIME COMPARISON

THIS DATA DOES NOT INCLUDE DATA FIELDS MARKED BY THE OFFICER AS UNKNOW

2022 DATA IS PRELIMINARY AND DOES NOT NECESSABILY NOLUDE FINAL REPORTS (FORM 5, CORONER, AND/OR TOXICOLOGY), 2021 DATA IS NOT FINAL UNTIL THE END OF DECEMBER 2022.

NOTE: The monthly report will be distributed by the 7th of each month.

Key: Fatalities=Total number of reported fatals (vehicle occupants, pedestrian, motorcyclist, bloydist, and other).
Vehicle Occupants = Driver and occupant fatalities in a motor vehicle.

Vehicle Unrestrained = Driver and occupant fatalities in a motor vehicle unrestrained.

Pedeshran = Any person on foot, on a personal conveyance, or in a building.

Motorcyclist- A person riding any motor vehicle that has a seat or saddle for the use of its operator and is designed to travel on not more than three wheels in contact with the ground.

Bicyclist= A person on an other road vehicle that can be propelled by pedaling (bicycle, tricycle, unicycle, pedaloar, electric bike)

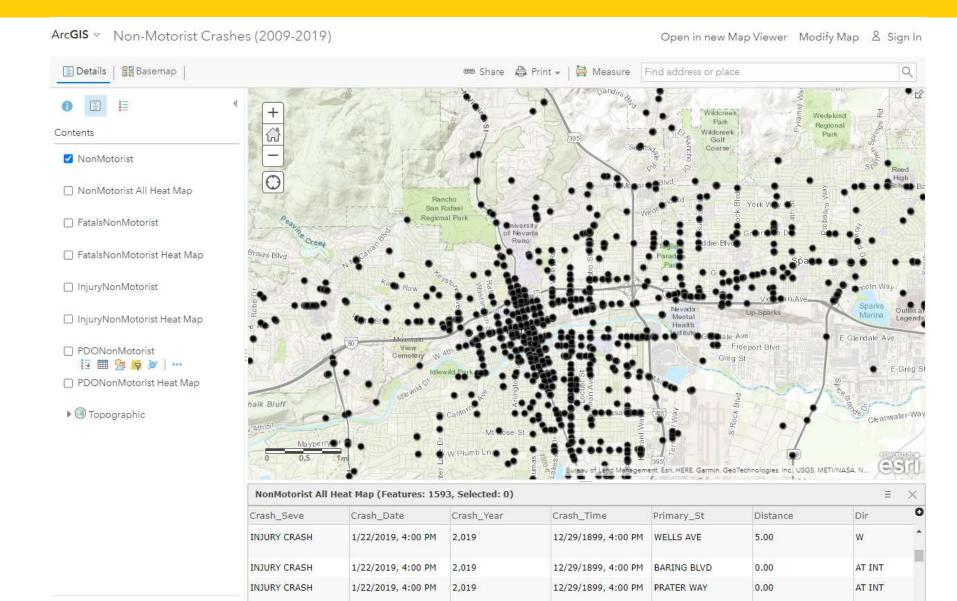
VASION REALIES & TERMS & TERMS

FARS Data for Washoe County

COUNTY	2021 Motorcyclist	2022 Motorcyclist	% Change	2021 Bicyclist	2022 Bicyclist	% Change	2021 Other Scooter, Moped, ATV	2022 Other Scooter, Moped, ATV	% Change
CARSON	0	0	0.00%	0	0	0.00%	0	0	0.00%
CHURCHILL	0	0	0.00%	0	0	0.00%	0	0	0.00%
CLARK	15	14	-6.67%	2	4	100.00%	0	0	0.00%
DOUGLAS	0	0	0.00%	0	0	0.00%	0	0	0.00%
ELKO	0	1	100.00%	0	0	0.00%	0	0	0.00%
ESMERALDA	0	0	0.00%	0	0	0.00%	0	0	0.00%
EUREKA	0	0	0.00%	0	0	0.00%	0	0	0.00%
HUMBOLDT	0	0	0.00%	0	0	0.00%	0	0	0.00%
LANDER	0	0	0.00%	0	0	0.00%	0	0	0.00%
LINCOLN	1	0	-100.00%	0	0	0.00%	0	0	0.00%
LYON	0	0	0.00%	0	0	0.00%	0	0	0.00%
MINERAL	0	0	0.00%	0	0	0.00%	0	0	0.00%
NYE	0	1	100.00%	0	0	0.00%	0	0	0.00%
PERSHING	0	0	0.00%	0	0	0.00%	0	0	0.00%
STOREY	1	0	-100.00%	0	0	0.00%	0	0	0.00%
WASHOE	3	1	-66.67%	0	0	0.00%	0	0	0.00%
WHITE PINE	0	0	0.00%	0	0	0.00%	0	0	0.00%
Reporting Period Total	20	17	-15.00%	2	4	100.00%	0	0	0.00%
Total	80			7			5		

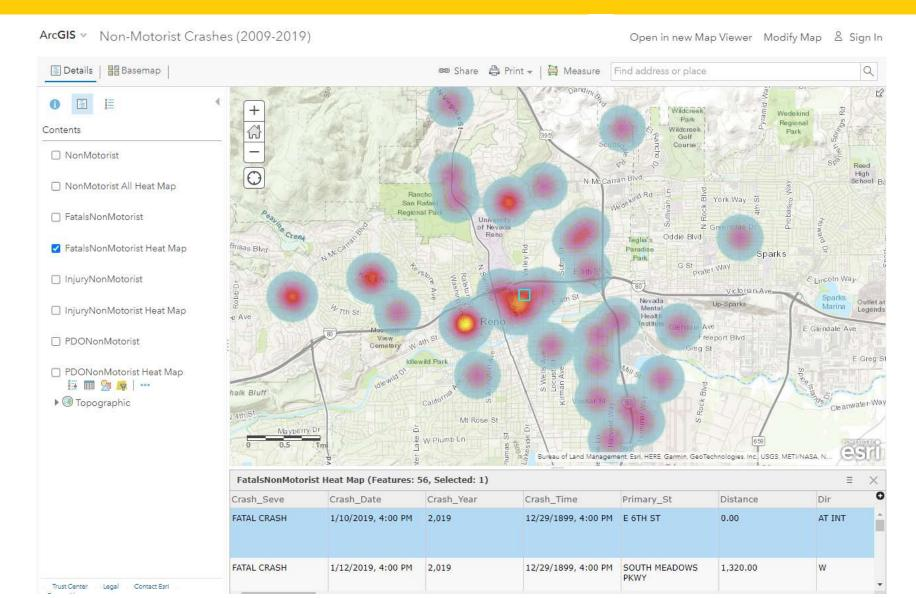
VASION READERS TO THE READERS TO THE

WC Data-Non-Motorist



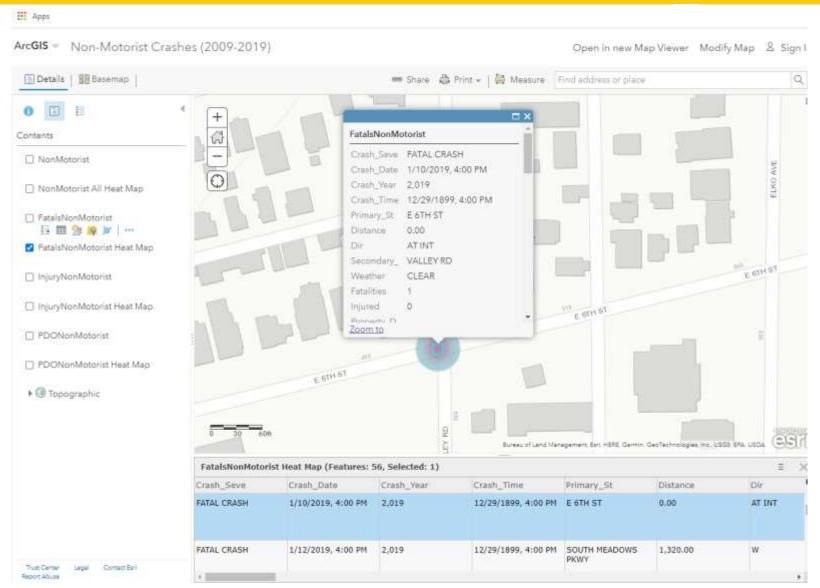
VASION MEADONS 2 ZERO

WC Data-Fatal, Non-Motorist



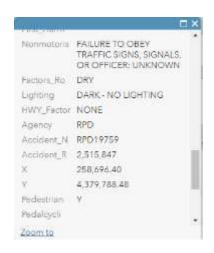
VISION RANGE TO SERVICE TO SERVIC

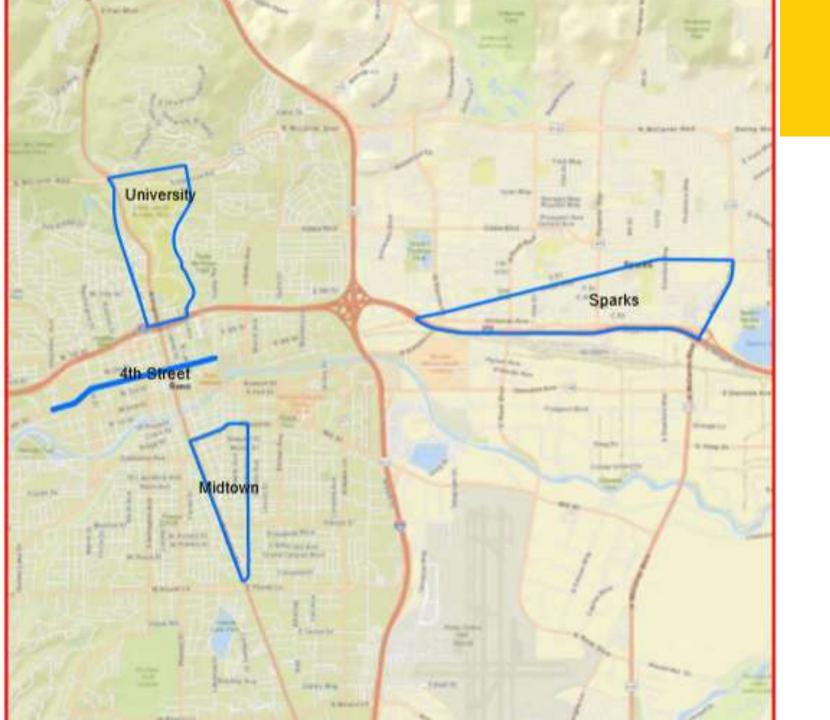
WC Data-Fatal, Non-Motorist









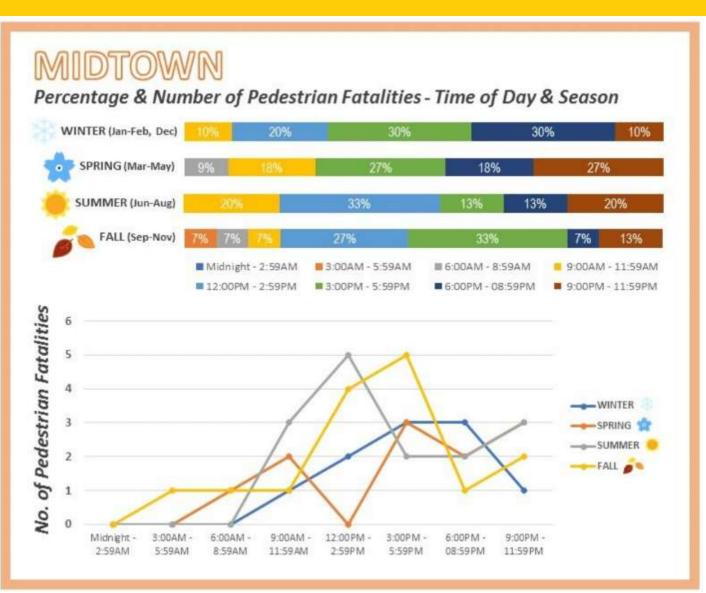


VASION MEASURES ZERO

- Sparks (Downtown)
- West 4th Street (Reno)
- Midtown (Reno)
- University of Nevada, Re

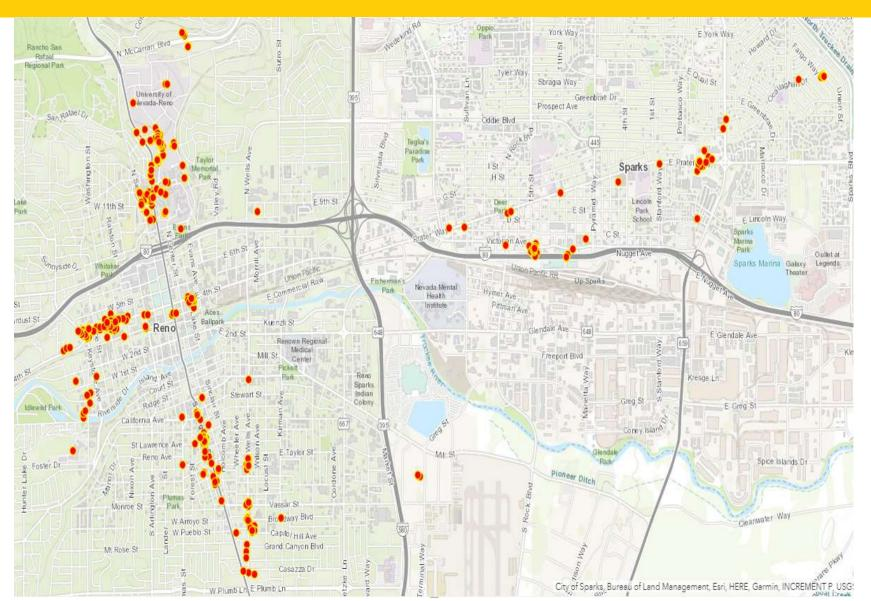
Crash data (2011 - 2016)

- Time of Day and Season Specific
- Pedestrian Actions
- Driver Actions
- Serious and Fatal Injury Pedestrian Crash Locations
- Lighting Conditions
- Pedestrian Crashes by Age Group
- Driver Impairment
- Pedestrian Impairment



VASION READERS TO THE READERS TO THE

Pedestrian Survey



Pedestrian Survey



Received input from 1,577 members of the public November 26-30, 2018

 Vision Zero Task Force talked with 576 pedestrians one- onone

November 26, 2018 – January 4, 2019

1,001 online surveys Submitted

Questions Concerning:

- Sidewalks
- Street crossings and roadways
- Drivers
- Safety
- Demographics (optional)

Action Plan

Three compone

- 1. Programm
- 2. Street Designation
- 3. Communit
- Measurable (
- Used equitak decisions and throughout o

RESOLUTION

RESOLUTION ENDORSING THE VISION ZERO TRUCKEE MEADOWS ACTION PLAN AND SUPPORT OF THE GOAL TO ELIMINATE PEDESTRIAN DEATHS IN WASHOE COUNTY BY THE YEAR 2030.

WHEREAS, over the past 10 years, 327 people have died while walking, biking, or driving on Washoe County roadways; and

WHEREAS, between 2012-2017, 28% of the fatalities in Washoe County were pedestrians; and

WHEREAS, traffic deaths and serious injuries in the United States have disproportionately impacted low-income households, older adults and youth, people with disabilities, people of color and households with limited vehicle access; and

WHEREAS, Vision Zero Truckee Meadows provides a framework for reducing traffic deaths and serious injuries through a comprehensive and data-driven approach; and

WHEREAS, in October, 2017, the region initiated on its commitment for a greater culture of safety and formed a Vision Zero Partnership through the Vision Zero Truckee Meadows Task Force; and

WHEREAS, the Vision Zero Truckee Meadows Task Force implemented a pedestrian safety campaign in 2019 to engage the local community and partners with meaningful outreach and messaging and activate everyone to take ownership and participate in saving lives on our roadways through the Don't Kill A Dream awareness campaign; and

WHEREAS, the Vision Zero Truckee Meadows has completed an Action Plan with the support of local leaders, city, county, state and federal agencies, community stakeholders, the public and private sector to identify solutions for the Truckee Meadows to make equitable data-driven decisions to improve safety throughout our community;

RESOLVED, by the Board of Commissioners of Washoe County that does hereby adopt and endorse the Vision Zero Action Plan and the goal to eliminate pedestrian deaths in Washoe County by the year 2030.

ADOPTED this 10th day of September, 2019.




Washoe County Commission

R19-054



- ✓ Build a Task Force
- ✓ Zero Pedestrian Fatalities by 2030
- √ <u>www.visionzerotruckeemeadows.com</u>
- ✓ Collaborate with NHSP
- ✓ Integrate traffic calming and complete streets to lower the 85th percentile speeds and improve pedestrian safety
- ✓ NDOT and UNR have collaborated and are wrapping up a lighting study

- ✓ All traffic signals updated for pedestrian timing
- ✓ NDOT has added reflective yellow backplates on signal heads
- ✓ Bus Stop Improvement and Connectivity Program (3-year project)



✓ Pedestrian Safety Zone established on 4th Street between Center and Record (1st in the State and more to come)





Renown Trauma Center Statistics:

Vision Zero Truckee Meadows partner Renown Trauma Center is sharing information about patients who ended up in the Trauma Center because of a pedestrian crash between March 2020 and March 2021.

- 118 people were admitted due to pedestrian crashes.
- 55% of people were admitted during fall and winter months
- 44% of pedestrians hit between 7 p.m. 6 a.m.
- Males were most likely to be hit
- 17 out of 118 patients went directly to surgery
- 6 people died in the hospital
- 14 out of 118 people were discharged to nursing homes
- 30 out of 118 were 55 years of age and older
- 13 were children under the age of 15

officer ell: 775-420-1727

inager Cell: 775-771-6453

Change Approaches en Dusk and Dawn

rginia Street between na Beauty Lounge at

on, Reno Police ws Project Manager ring with Renown

ro Truckee Meadows

aution as we approach the arlier and Nevada statistics and dawn.

arts to keep our community safe, the task force is joining the statewide #Dusk2DawnNV safety marketing campaign for the second year in a row. The campaign prompts the community to take extra roadway safety precautions to bring the number of pedestrian fatalities in our region to zero. The community can join the conversation on social media by sharing how they are staying safe using the hashtag #Dusk2DawnNV. The campaign will also be featured on RTC bus advertising.



VISION ZERO

HOME

ABOUT ~

SAFETY IN ACTION

RESOURCES ~ (

CONTACT US ~



Don't Kill A Dream

The Don't Kill A Dream campaign focuses on life's biggest moments, such as taking an exotic vacation or marrying the love of your life. These dreams can be shattered in an instant on our roads because of another driver's bad decision.

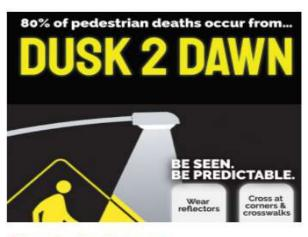
Download Poster



Neighborhood Speeding Campaign

Download your own speeding campaign sign.

Download Poster



Dusk to Dawn

The Vision Zero Truckee Meadows (VZTM) is a regional task force and we are working to make our roads safer for everyone. In 2019 there were 284 traffic fatalities on Nevada roads. Thirty-five traffic fatalities occurred right here in Washoe County and 16 of those were pedestrian fatalities. These are our friends, our families, and our neighbors.

Download Poster



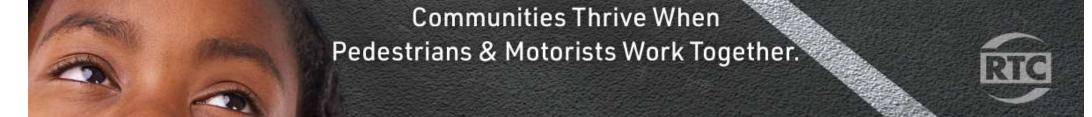
STICK TO THE SPEED LIMIT

JUST 5 MILES OVER
THE LIMIT IS TWICE
LIKELY TO KILL.




VISIONZEROTRUCKEEMEADOWS.COM









- ✓ Engage and partner with SRTS
 - TE Spot 10-Fuel Tax Project RRFB
 - Valley Rd & Sadlier Wy
 - W. 7th St & McDonald Dr
 - Mayberry Dr & Keele Dr
 - Golden Valley Rd & Estates Rd
 - Sparks Blvd & Ion Dr
 - Steamboat Pkwy & Horse Ranch
 Rd
 - Western Skies Dr & Brown ES

What's Next?



- Working to update the Action Plan
- Goal is to include Safety Projects
 Regionally
- Apply for Funding



VXSIO NTRUCKEE & MEADOWS & A CONTROL OF THE ADOLES & C

Questions

Rebecca Kapuler
RTC Senior Planner
rkapuler@rtcwashoe.com